



27 NORTH YORKSHIRE ROSEBERRY TOPPING

OS Explorer map OL26 > Buy maps at: ordnancesurvev.co.uk/shop



walking

Start

From car park walk up gravel track. Go through gate then turn R and immediately fork L. Turn L at next fork at bridleway sign. Leave wood via kissing gate and follow broad grassy path past stone shelter on R. Pass through second kissing gate and follow paved path to summit.

1 mile/0.6km With view of Teesside at your back, head down eastern flank on steep, windy path with wall on R. Go through bridlegate and fork R onto stony track. At National Trust sign for Newton Moor strike out L across heather, initially to R of lone fir tree and pond aiming 200 yards to R of rocky outcrop. (A path is indicated on map but undiscernable). As you approach outcrop head towards standing stone to R which comes into view. Maintain easterly direction. descending to sandy track. You should meet it close to Starfish decoy (barely marked on OS map: NZ 602124).


2.9 miles/4.7km At track turn I. At end go through bridlegate and turn L onto bridleway. Just before National Trust sign for Newton Moor turn R down sandy track in plantation. As track bears sharp L turn R down narrow footpath to Hanging Stone.


4.1 miles/6.6km Retrace steps to track, turn you started on.


DON'T MISS...

The late 18th-century shooting box found on the approach to Roseberry Topping.

R and immediately R again down winding path. At track turn R and at next junction turn sharp L. Fork and bear L on stony track. Pass through two bridlegates. Straight after the second gate turn R onto minor path. Continue ahead as path joins bridleway coming from L and contours around base of Topping. Pass through bridlegate then R onto track









PLAN YOUR WALK



ROUTE

Start/parking Newton under Roseberry car park, postcode TS9 6QS, grid ref NZ570128. £4.80/day. Contactless pay available Is it for me? Includes off-piste stretch (1.2km) across heather requiring good navigation skills Stiles: None

PLANNING

Nearest town Guisborough **Refreshments** The Kings Head Inn. Newton under Roseberry (inncollectiongroup.com/ kings-head-inn)

Public toilets At car park **Public transport** Bus 18 Saltburn-Stokeslev. Mon-Fri (coathamcoaches.co.uk) Map OS Explorer OL26; Landranger 93

VIEW THE WALK ON OS MAPS ONLINE:

walk1000miles.co.uk/cwroutes

IN ASSOCIATION WITH



YOUR RATING