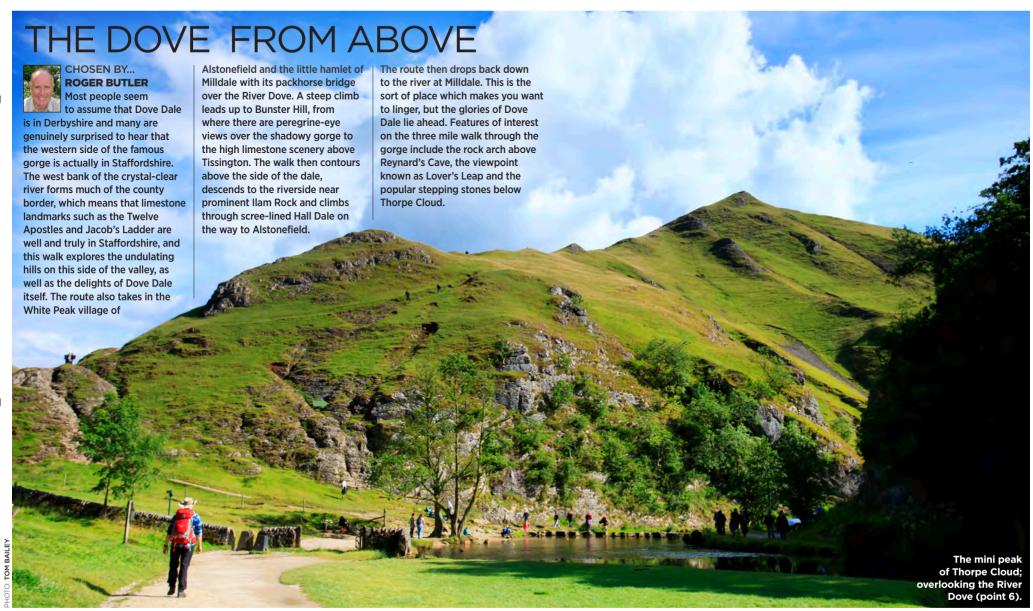
27 STAFFORDSHIRE/DERBYSHIRE BUNSTER HILL & DOVE DALE

Distance: 8 miles/13km Time: 6 hours Grade: Moderate







27 STAFFORDSHIRE/DERBYSHIRE BUNSTER HILL & DOVE DALE

walking

OS Explorer map OL24 Buy maps at: ordnancesurvey.co.uk/shop

■ Start

From car park turn R on lane for 100m. After field, cross stile on L (marked Open Access) and climb uphill on indistinct path through interesting limestone flora with occasional patches of scree. The steep ascent of approx, 100m climbs a southern spur of Bunster Hill with alorious views over Dove Dale and the pyramidal summit of Thorpe Cloud - the hills rise dramatically above the fertile pastures around Ashbourne. The crest of Bunster Hill now lies ahead - follow a series of undulating knolls which stretch for 450m to a stile on L. just before wood on skyline. Walk to next field corner, at the top of a long grassy ridge, turn sharp R and contour ahead for 370m with wall/fence on R. Join concessionary path at the gate on R, continue N, pass barn on R and after 200m turn R on track by llamtops Farm, leading E towards Air Cottage.

11/4 miles/2km Follow footpath signs around S of cottage, descend into trees and turn sharp L on established woodland path (route varies from right of way shown on OS map) along western rim of Dove Dale.

Continue for 750m, over two stiles, to path junction. Turn R. steeply downhill, through dense woodland with many timber steps, to River Dove. Turn L for 400m, pass through squeeze stile, and go L up the dry valley of Hall Dale.


2½ miles/3.75km Good path runs up the dale for 1.5km, with stiles and gates, and leads NW to fields at Stanshope, Walk up to track, turn L for 100m and go R at junction of lanes. Pass Grove Farm on R and walk downhill for 500m on path between walls. Cross lane, pass through squeeze stile and follow bridleway, initially steeply through trees, for 700m through fields to Alstonefield

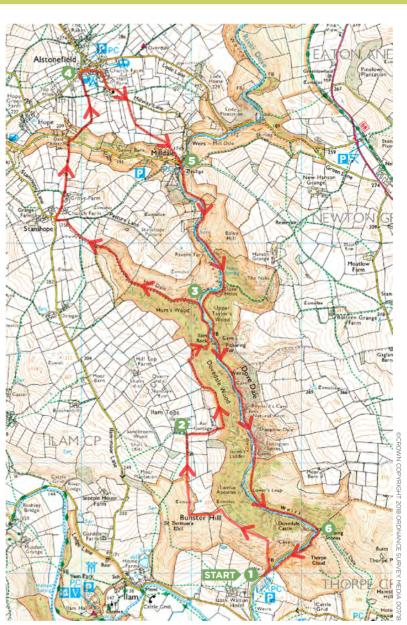
4½ miles/7km After exploring the attractive village, join Millway Lane which leads S past the church. Go through first small gate on R after church and walk S-SE to a squeeze stile near corner of field. Veer R and continue downhill, over sloping fields, via two small gates to reach small flight of steps into Milldale, where National Trust information barn can be found by the old packhorse bridge.

51/4 miles/8.25km

Cross bridge and join the path running S along the E side of the river - you are now in Derbyshire. The walk is straightforward and twists between Balev Hill and Raven's Tor to pass the caves at Dove Holes after 1.3km. The valley widens, but narrows again near the spire known as Ilam Rock. A section of timber decking carries the path through the narrowest part of the gorge. Look for the stone arch by Revnard's Cave, high on L. and continue S to pass the rocky pinnacles known as Tissington Spires. The path climbs over a crag called Lover's Leap, with views over the river to spires known as the Twelve Apostles. The valley is wooded but until sixty years ago tree cover was limited as the slopes were grazed by sheep - clearance has now taken place to help recreate the famous views.

73/4 miles/12.5km Continue to the stepping stones and, after 4.5km of scenic splendour, cross river here (if conditions allow) to ioin the lane back to car park or continue, after a sharp R bend, on riverside path below Thorpe Cloud to a footbridge linking to start. CW





PLAN YOUR WALK



ROUTE

Start/parking Car park (with fee) at south end of Dove Dale, DE6 2AY. grid ref SK146509 Is it for me? Field, wood

and riverside paths with some steep ascents and descents Stiles 8

PLANNING

Nearest town Ashbourne

Refreshments

The George in Alstonefield Public toilets Alstonefield: car park at south end of Dove Dale (charge) **Public transport** Nearest

station Derby, with bus links to Ashbourne and the on-demand Moorlands Connect bus (01335 342951)

Maps OS Explorer OL24: Landranger 119

VIEW THE WALK ON OS MAPS ONLINE:

Ifto.com/cwroutes

IN ASSOCIATION WITH





TIME TAKEN

YOUR RATING