


23 DENBIGHSHIRE LLANDRILLO & CADAIR BERWYN

Distance: 10½ miles/16.8km Time: 5-6 hours Grade: Challenging









CHOSEN BY **MATTHEW PIKE** It took until 1987 for someone to realise

that Cadair Berwyn's high point was in the wrong place. Cheshire walker Bernard Wright noticed the peak 400 vards south was a few metres higher than the trig point. At 2723 feet, the mountain is the highest in the Berwyn Range in north-east Wales. This walk starts and finishes in Llandrillo - a pretty village in a peaceful valley, featuring a cluster of whitewashed houses, a handsome parish church and a charming 18thcentury arched bridge. The trail ascends Cadair Berwyn via the vast moorland on its western side, the gentle

nature of which contrasts sharply with the dramatic drops and rocky crags that face east

Start

Head to main road, turn L and, after passing war memorial, take lane forking R following Tegid Way. At end of lane where tracks fork, take R fork uphill. Follow for 2/3 mile. heading through several gates. As approaching larch copse. turn R at crossroads.

1 mile/1.7km Follow track alongside wall, then fence, on R. Pass two planted forests, then continue along grass track cutting through field. Head through gate, then continue

PLAN YOUR WALK




ROUTE

Start/parking Free parking by play area opposite Berwyn Restaurant, Llandrillo. arid ref SJ035371 postcode LL21 OSR Is it for me? Prolonged ascent of moderate gradient. Mostly along tracks, but boggy on descent and route finding ability needed in places Stiles 2

PLANNING

Nearest town Bala Refreshments The Dudley Arms (01490 440223) or Berwyn Restaurant (01490 440550, open Thu-Sun). both in Llandrillo Public toilets By car park in I landrillo Public transport Frequent

T3 bus between Wrexham. Bala, Dolgellau and Barmouth stops at Llandrillo (traws.cymru) Maps OS Explorer 255: Landranger 125



DATE

WALKED

TIME TAKE

23 DENBIGHSHIRE LLANDRILLO & CADAIR BERWYN

OS Explorer map 255 Buy maps at: ordnancesurvey.co.uk/shop

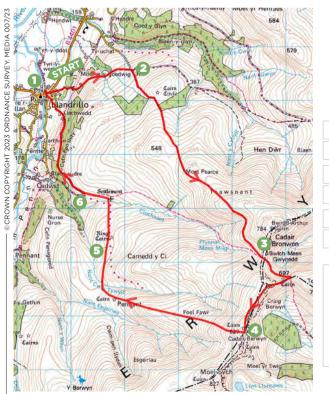
up R shoulder of Moel Pearce Head through gate, then up another slope staying close to fence on L. On ascent track forks and rejoins. Shortly after this, as track plateaus, take R fork, which leads to saddle.

4 miles/6.4km

At saddle go through gate. Path soon swings R and up to next ridge. Head through gate. then immediately R through another gate, then follow path uphill with fence close on R. At top, turn L to follow main ridge path to Cadair Berwyn trig point. Continue for 400 vds to true summit, then return to tria.

5¾ miles/9.4km Turn L. cross stile and continue Path forks then reioins and plateaus before descending to footpath sign. Turn R here and follow path over stream and through gate. then continue, ignoring path forking R, and sticking to most obvious path ahead. Head through gate, then cross succession of streams. Pick up rough path (ignoring track forking R) and keep fence close on L.

8 miles/12.9km Follow fence, then wall. Ignore gate on L and continue through another gate ahead. Walk down steep bank, cross stream, then immediately turn L. At cluster of trees continue up bank and pick up rough track with stream on L. This



soon meets another rough track before reaching gate.

9 miles/14.3km

Head through gate, then immediately through another gate (forking R off track), and follow fence on R. As you approach forest, take L fork through forest, ignoring rough track forking R. Continue to L side of forest. At fork, take R option continuing alongside forest. Soon track descends past farmhouse and becomes

lane. Follow footpath sign L through field to hedge R of large oak, Turn R and follow hedge to kissing gate, continue to road, turn L. and car park is on R. W

VIEW THE WALK ON OS MAPS ONLINE:

walk1000miles.co.uk/cwroutes

IN ASSOCIATION WITH



